DORSET'S JURASSIC COAST

RFPRINT

Rodney Legg

Fed up with being lectured by your walking guide books? Are you bored with being treated like a head-down hiker from the 1950s? Then Halsgrove's 'Boot Up' series of walking guides is for you – simple, straightforward and modern and with all the important information: where to park, where to go, where to take the kids and where's the pub! Rodney Legg provides all the answers in ten walks, packed with colour photographs, along Dorset's unique World-Heritage Jurassic Coast

The ten circular walks, ranging from 5 to 8 miles, suit the needs of families, groups of friends or individuals looking for a gentle stroll or a longer walk, and reflect the many varied facets of the area – its people, its history, and its working landscape and will help first time visitors to experience some of the great scenery the area has to offer. Many of the walks feature a pub along the route. The walks centre on Lyme Regis; Golden Cap; Burton Bradstock; Abbotsbury; Portland; Ringstead; Lulworth; Tyneham; Worth Matravers and Studland.

Halsgrove's new-format guidebook, containing maps, photographs and useful information will ensure a great walking experience. Packed with colour, the book is an ideal reminder of a visit to the area.



ABOUT THE AUTHOR

Rodney Legg was a prolific author and historian who published hundreds of country walks. Nationally he was active in the environmental movement having been chairman of the Open Spaces Society and was a member of the ruling council of the National Trust from 1990–2009.


For a full listing of all Halsgrove titles, please visit our website at www.halsgrove.com

The Halsgrove Group includes DAA Halsgrove Ltd., Halsgrove Ltd. & Halstar Ltd.

Registered in England & Wales Nos. 4136732, 6029724 & 6472636 at Halsgrove House, Wellington TA21 9PZ.

Imprints: Halsgrove, Ryelands, Halstar, PiXZ Books & Halswood Journals. Halsgrove® is a registered trademark. Copyright© 2016

HALSGROVE TITLE INFORMATION



Format: Hardback with full colour cover, 64pp, 110x155mm,

illustrated with colour photographs and sketch maps

Price: £4.99

ISBN: 978 1 906887 65 0

Imprint: PiXZ

Published: 2008, 2010 and August 2016



Halsgrove Publishing, Halsgrove House, Ryelands Business Park, Bagley Road, Wellington, Somerset TA21 9PZ Tel: 01823 653777 Fax: 01823 216796 www.halsgrove.com e-mail: sales@halsgrove.com

A BOOT UP


DORSET'S JURASSIC COAST



Durdle Door




Smugglers Inn





Above: Chesil Beach view Left: Golden sand Below: The Cobb at Lyme

Example of a double-page spread.



50 metres we come to the comon and and/or beside Rock Point Inn., below Bell CET and Broad Street.

Confinue straight ahead (SW) along Marine Parade. Glance up at the asternatious 18th-Library Cottage in 200 metres. In a

Further 800 metres we pass the Royal Standard and then reach the road (S) leading to the **Cobb** in 150 metres. This provides on essential 250 metre diversion ground its andern couseworks

Then we return to the Cobb Ante beside Monmouth Booch and turn left into Octobe Terrore (W). Turn right on the other side of the bowling green (M) in 250



in 200 metres, beside chalet No. 12, which is called Cobb View. Climb the

At the top of the steps we crass a stille into a field on Ware Cliffs. This is National Trust through the gate. The next gate, on the left, returns us to the car-park in



